

13.07.2018

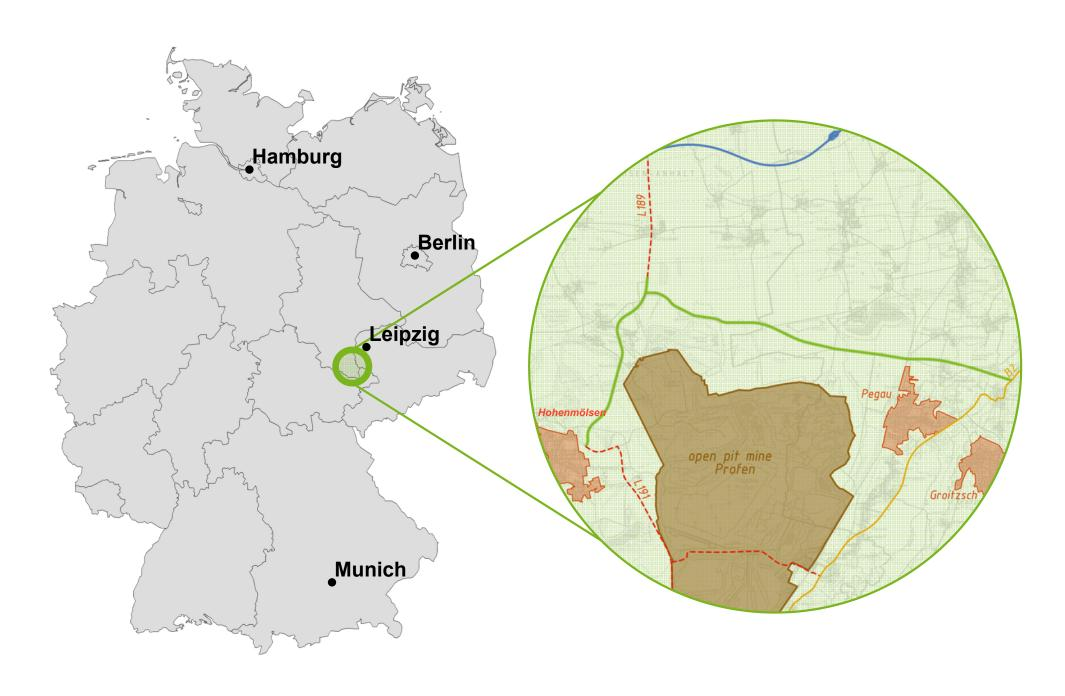
TRANSREGIONAL CONNECTION OF REGIONAL ECONOMIC HUBS

European Coal Regions in Transition – Project Lab Dr. Kai-Mark Steinbach, Chief Financial Officer



Region: southern Saxony-Anhalt/ western Saxony





Project Decription



Project

East-West Connection around Profen Mine

Regional Partners





Project Details

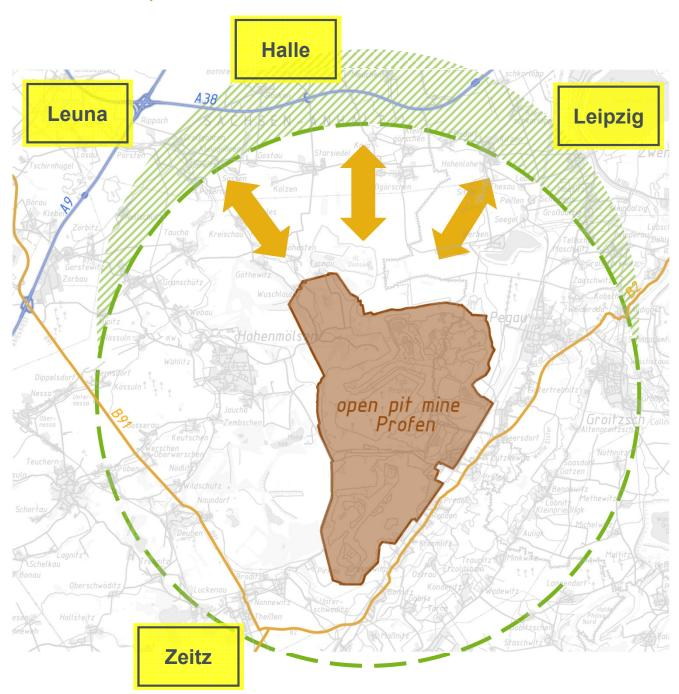
- Re-establishment of connection between the cities of Hohenmölsen and Pegau/Groitzsch
- Length = about 12 km
- CAPEX total = about EUR 55 million*

Background

Imperative element for development of an efficient infrastructure in the region

Status Quo - Potentials and Weaknesses I





POTENTIALS

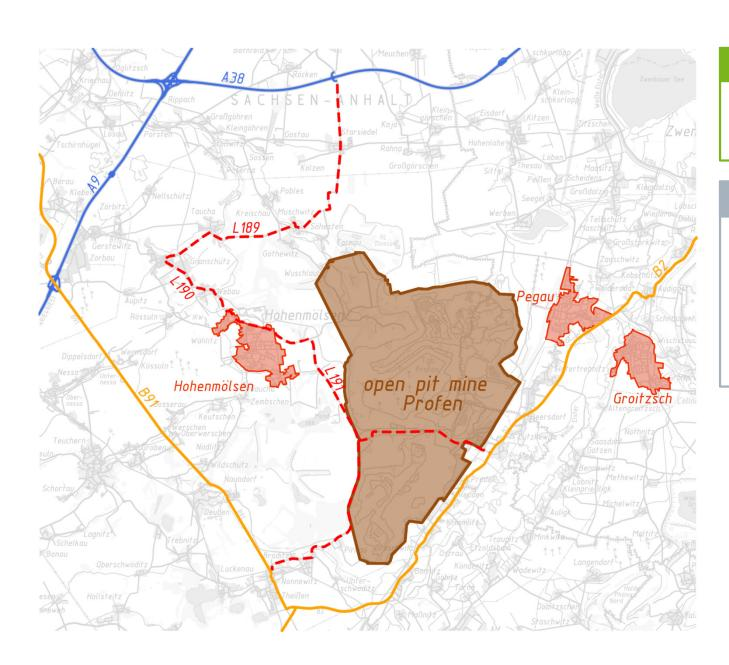
- Good opportunities for transport connections outside the mining region
 - Highways A9 and A38
 - Federal roads B2 and B91
- Proximity to economic centers
 - Leuna 30 km
 - Halle 60 km
 - Leipzig 40 km

WEAKNESSES

 Missing efficient connections to transregional road network

Status Quo - Potentials and Weaknesses II





POTENTIALS

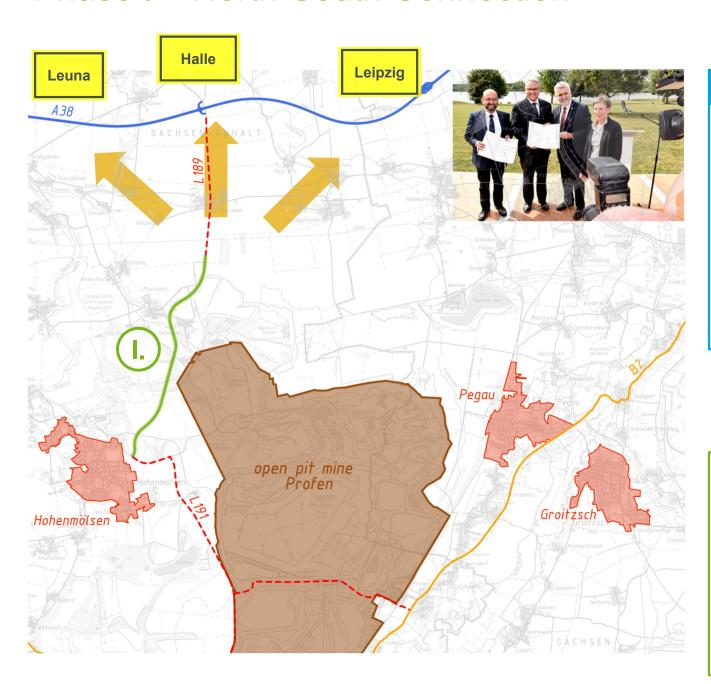
Development of an integrated economic area

WEAKNESSES

- Separation of regional economic hubs
- High traffic volume and transit traffic in surrounding communities

Phase I – North-South Connection





NORTH-SOUTH CONNECTION

- Length = 6 km
- Financial support provided by Saxony-Anhalt and EU
- Funding commitment letter handed over on 25 June 2018
- Construction period: 2018 - 2022

- Establishment of direct connection to highway A38 and connection to economic centers
- Reduction of traffic load in the communities
- Increasing attractiveness of the area

Phase II – East-West Connection





EAST-WEST CONNECTION

- Consistent development of transport infrastructure to create an integrated network of regional economic hubs
- Length = 12 km
- CAPEX total = EUR 55 million*

- Creation of an integrated economic area in the region
- Impetus to be provided for structural development from within the region itself

*first estimate

Structural Development – Post-Mining Landscape





CLOSED LOOP OF ROADS

- Creation of an efficient loop connection around the future Domsen lake
- Exploration of future economic and tourism potentials





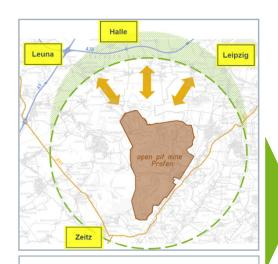




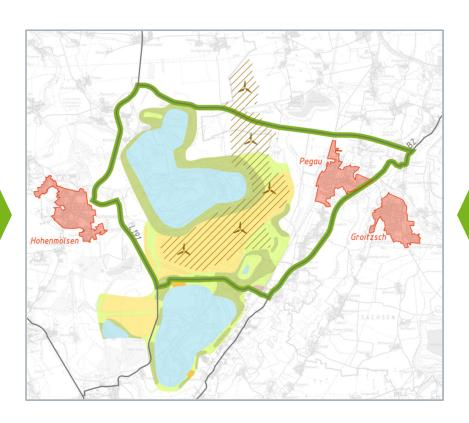


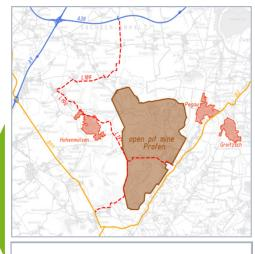
Structural Development – Transregional Connection





 Missing efficient connections to transregional road network





Separation of regional economic hubs

ECONOMY

- Providing impetus for sustainable economic development in the region
- Strengthening the attractiveness of the region
- Creating an integrated economic area for exploration of economic potentials

PEOPLE

- Increasing residential attractiveness
- Shorter commuting distances
- Reducing traffic load in the communities
- Improving emergency escape routes and
- Offers of public transport



